

Welcome to the Parish of Bilton-in-Ainsty with Bickerton

A Guide to Facilities & Services within the Parish Produced by the Parish Council

Table of Contents

Representatives of Local and Central Government
Facilities & Services in the Parish & Surrounding Villages
Parish History



Representatives of Local and Central Government:

The Parish Council meets every third Monday of the month, except August and December. The agenda is posted on the Notice Boards in each village and on the website.

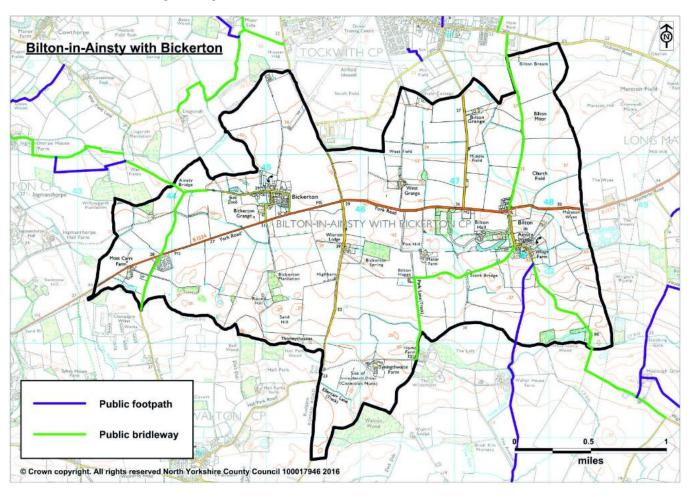
Members of the public are welcome to attend the meetings and may ask questions or make statements on the business of the Parish Council. Notice of the question should be given at least seven working days prior to the meeting. At the discretion of the Chairman, questions or statements may be made at shorter notice. No member of the public may speak for more than three minutes, or for any other part of the meeting. The maximum time allowed for this part of the meeting is 15 minutes.

The Parish Council has certain powers in law and works directly with the District and County Councils on matters relating to such things as planning, highways (which includes Rights of Way) and the environment generally.

Detail of all Councillors and Representatives of Local Government can be found on the following link:

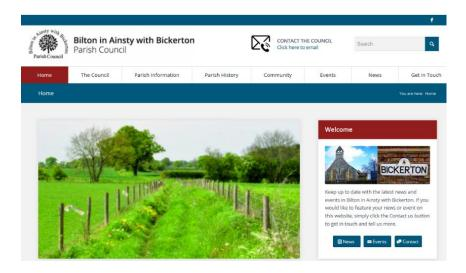
https://www.biltoninainstywithbickerton-pc.gov.uk/the-council/councillors

Parish Boundary Map



Parish Council Website

https://www.biltoninainstywithbickerton-pc.gov.uk/



Parish Council Facebook Page



https://www.facebook.com/groups/525799651198276

Local primary and secondary schools

Please find below contact details for local primary, secondary schools and pre-school. There are numerous other schools available in the surrounding area.

Tockwith Primary School, Tockwith, York • tockwith.ebor.academy • 01423 358375	King James High School, Knaresborough, Nr Harrogate www.king-james.co.uk 101423 866061	Tadcaster Grammar School, Tadcaster, Nr Leeds • http://tgs.starmat.uk • 01937 833466
• 01423 358829	• 07515 385956	• 01423 358188

Doctors, Hospitals, Dentists, Vets

Doctors Surgeries	
Springbank Surgery Green Hammerton & Tockwith	Crossley Street Surgery Wetherby
Web: www.springbanksurgery.co.uk Tel: 01423 330030	Web: www.crossleystreetsurgery.co.uk Tel: 01937 543200
Hospitals	
Harrogate District Hospital Tel: 01423 885959	York District Hospital Tel: 01904 631313
Leeds General Infirmary Tel: 0113 2432799	
Dentists in Wetherby	
,	
Ashby Dental Practice Tel: 01937 580530	Hopkinson Dental Practice Tel: 01937 583028
Keith Morris & Associates Tel: 01937 583502	
Vets Surgeries	
Westwood Veterinary Boston Spa Tel: 01937 842210	Parkhill Vets Wetherby Tel: 01937 582025

Public Transport

The villages are serviced by bus routes to both York and Wetherby. Please note these buses do not run in the evening or on Sundays.

Update: Oct 2022 – Notice has been received that this service (route 412) is under threat of removal. TBA

For the current timetable please go online at:

www.wymetro.com

Leisure Activities

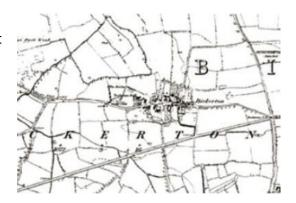
The Tickled Trout – Bilton in Ainsty	T: 01423 359006	
Spotted Ox – Tockwith	T: 01423 358387	
Boot & Shoe – Tockwith	T: 01423 258232	
Costcutter & Post Office – Tockwith	T 01423 359549	
Milk delivery in Bickerton	T: 01937 833688	
Newspaper & milk deliveries	T: 01423 358591	
Bilton in Ainsty Cricket Club	T: 01904 795828	
Tockwith Players Drama Group	T: 01423 359378	
Tockwith Junior Football Club	www.tockwithjuniors.com	
Village Chatter	Admin: Denise@ajpromotions.co.uk pr Mikehanson5@btinternet.com	
Bickerton CommunityGroup		

Worship

St Helens Church	St Josephs RC Church
Bilton in Ainsty	
	Wetherby
	www.stjosephs-wetherby.org.uk
ruralainstyparish@gmail.com	Developed Management Andrews Commence ill
	Reverend Monsignor Andrew Summersgill
For details of services visit:	St Josephs Presbytery,
www.achurchnearyou.com/church/18852/	20 Westgate,
	Wetherby
	,
Church of the Epiphany	T: 01937 582283
Tockwith	
www.tockwithchurch.co.uk	St Many's Church
Nr. 5 144 11 011	St Mary's Church
Vicar: Revd. Martin Otter	Tadcaster
The Vicarage,	www.stmarystadcaster.co.uk
Rufforth,	
York YO23 3QT	
·	
T: 07842 106044	

Parish History & Additional Information.

Bilton in Ainsty and Bickerton villages have been linked since Norman times. The Doomsday Book (1086) states that the combined area was approximately 3 miles in length and 3 miles in breadth. Cultivated land was said to have been equivalent to "9 plough area", and the population was noted as including "8 villeins (feudal serfs) with 4 ploughs".



The Norman invaders took over Church administration in these parts around 1150 and probably commenced their work of reconstructing the Saxon church known as St Helens. Seven centuries later the renowned architect Sir Gilbert Scott was involved in the restoration of the church.

Bilton in Ainsty owes its name to the fact that the first settlement was on land farmed by a man called 'Bilo', with ton being added as a derivation from Saxon for village or farmstead. Bickerton means 'Bee Keeper Farm'.

Sometime during the 1500's the Wharton family, who had lived in Healaugh for centuries, bought a 470 acre estate which included Bickerton, Bilton Syningthwaite and Walton. Phillip, Fourth Lord Wharton, was a staunch puritan and did much to encourage the Church in the area.

This same area changes hands again in 1871, being bought by Mr A F W Montague of Wighill for £30,000.

In 1931, part of what formed 'The Ainsty Estate' including Ingmanthorpe Hall, parts of Bilton in Ainsty, Long Marston, Kirk Deighton, Wighill and Wetherby, plus the whole of Bickerton and Cowthorpe villages, was sold at auction.

Since 1994 most of Bilton in Ainsty village has enjoyed Conservation Area status. Today there as some 354 people shown on the Electoral Register living in about 168 dwellings, split between the villages.

Present Day Context

The Parish of Bilton-in-Ainsty with Bickerton (The Parish) is a rural parish consisting of two separate villages with outlying farms. It extends to approximately 1219 hectares (3464 acres). Bilton in Ainsty and Bickerton have similar populations of 147 and 190 respectively, according to the electoral register, December 2006.

The Parish lies in North Yorkshire, although the western boundary of the Parish is the county boundary with West Yorkshire. It is in the area administered by Harrogate Borough Council.

The villages lie either side of the Wetherby to York Road (B1224). Rudgate, a Roman road, crosses the Wetherby-York Road and links Tadcaster with Boroughbridge.

Wetherby is the nearest town lying some 3 miles to the west of the parish, and the cities of York and Leeds are 10 and 17 miles, respectively. The A1 motorway runs 2 miles to the west.



A bus service between York and Wetherby runs along the B1224

Other than farms the only business premises are a garage on the Wetherby- York road and a public house in Bilton in Ainsty, The Tickled Trout. The nearest convenience store and Post Office is in Tockwith (2 miles) and the nearest supermarket is in Wetherby.

Further information and maps can be found on our website.

Parish Notice Boards

There are Notice Boards located in each village. Please take time to looks at these. They are updated regularly.

BICKERTON

There are two notice boards. One is situated just before the red BT telephone box and the other is at the other end of Main Street outside Nemosyne.

BILTON IN AINSTY

One notice board is situated at the entrance to Westlands near to The Tickled Trout and a second board is on Moor Lane.

If you wish to include any information on the notice boards please contact the Clerk to the Parish Council.

And finally..... if you are new to the parish, a very warm welcome indeed.

